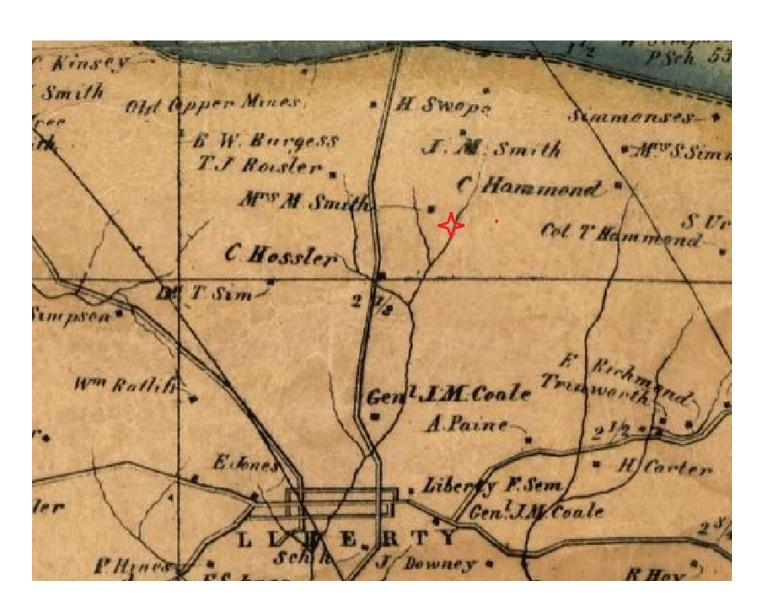
Leonard Reddick Sr. Frederick County Maryland

Leonard Reddick Sr. property is located 1.5 miles north of Libertytown Maryland off of Green Valley Road and south of Copper Mine Road. The first property obtained was from Francis B. Sappington in 1797 for 195.5 acres and the second property was from Susannah Richards in 1805 for 55 acres. Leonard Reddick Sr. died intestate in 1827. The property was sold off around this time.

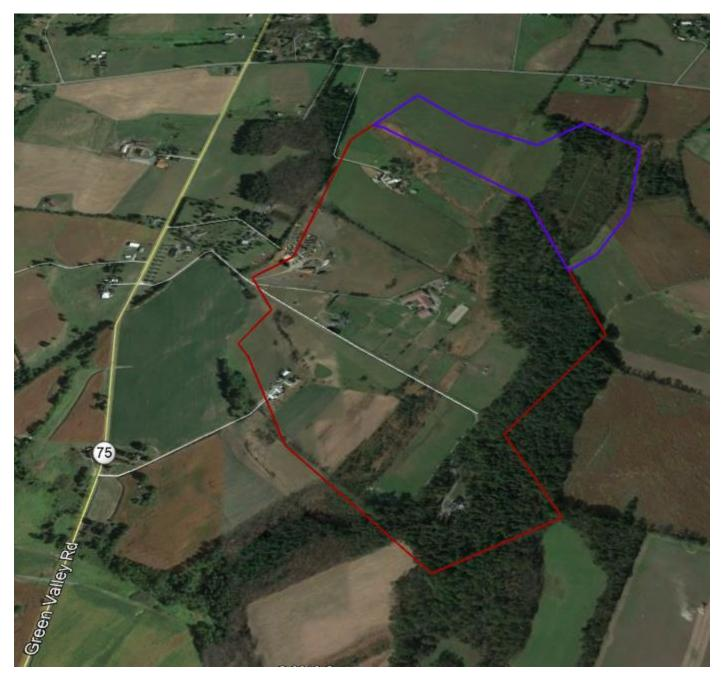
© Jeffrey A. Duvall (Maryland Historical Mapping) 2019





Sappingtons Retreat (195.5 acres)
Francis B. Sappington
5 May 1796
Frederick Co. Patented Survey # 4222

Note: All boundary lines approximate location



Leonard Reddick Sr. from Francis Brown Sappington

13 April 1797

Frederick Co. Deed WR 15-298 (195.5 acres)

Leonard Reddick Sr. from Susannah Richards

2 March 1805

Frederick Co. Deed WR 26-528 (55 acres)

BOOM 843 mas 676

Recorded March 29, 1971 at 2:45 P.M.

THIS <u>DEED</u>, made this 29th day of March ,1971, by us, C. Ellis Hood and Lillian M. Hood, his wife, of Frederick County, State of Maryland,

WITNESSETH:

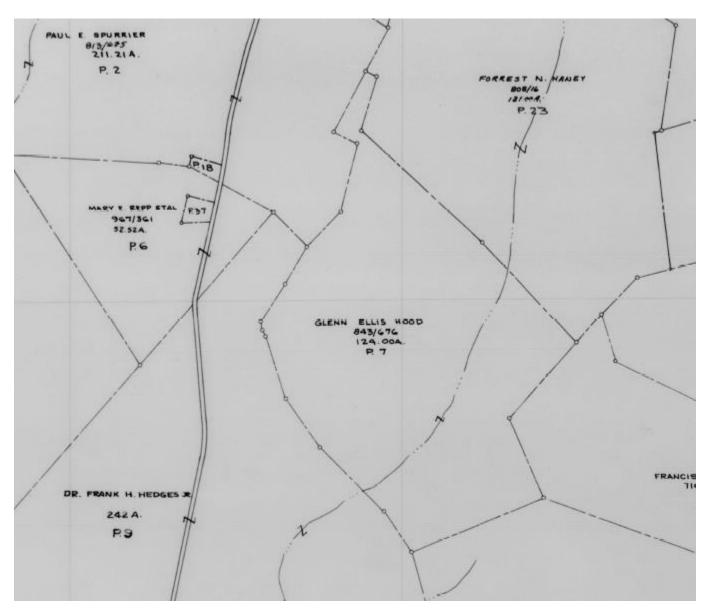
That for and in consideration of the sum of Ten Dollars (\$10.00) and other good and valuable considerations, the receipt of which is hereby acknowledged, at and before the delivery of these presents, we, the said C. Ellis Hood and Lillian M. Hood, his wife, do hereby grant and convey in fee simple unto Glenn Ellis Hood all that piece or parcel of land situate in Liberty Election District, Frederick County, Maryland, being parts of tracts of land called "Sappington's Retreat" and "Elbert's Inheritance", beginning for the same at the beginning of "Sappington's Retreat", and running with it three courses, (1)

North 62° East 60½ perches, (2) North 25° West 47½ perches, (3) North

Frederick Co. Deed 843-676 (124 acres)

29 March 1971

int Ma. 290628



Frederick Co. Tax Map 1977



Glenn Ellis Hood Frederick Co. Deed 843-676 (124 acres) 29 March 1971



Leonard Reddick Sr. & Glenn Ellis Hood